

Received: 29 June 2018 Accepted: 14 November 2018 Published online: 13 December 2018

OPEN The archaeological ensemble from Campoverde (Agro Pontino, central Italy): new constraints on the Last Interglacial sea level markers

F. Marra¹, C. Petronio², P. Ceruleo³, G. Di Stefano², F. Florindo¹, M. Gatta^{4,5}, M. La Rosa⁶, M. F. Rolfo⁴ & L. Salari²

We present a combined geomorphological and biochronological study aimed at providing age constraints to the deposits forming a wide paleo-surface in the coastal area of the Tyrrhenian Sea, south of Anzio promontory (central Italy). We review the faunal assemblage recovered in Campoverde, evidencing the occurrence of the modern fallow deer subspecies Dama dama dama, which in peninsular Italy is not present before MIS 5e, providing a post-quem terminus of 125 ka for the deposit hosting the fossil remains. The geomorphological reconstruction shows that Campoverde is located within the highest of three paleosurfaces progressively declining towards the present coast, at average elevations of 36, 26 and 15 m a.s.l. The two lowest paleosurfaces match the elevation of the previously recognized marine terraces in this area; we define a new, upper marine terrace corresponding to the 36 m paleosurface, which we name Campoverde complex. Based on the provided evidence of an age as young as MIS 5e for this terrace, we discuss the possibility that previous identification of a tectonically stable MIS 5e coastline ranging 10-8 m a.s.l. in this area should be revised, with significant implications on assessment of the amplitude of sea-level oscillations during the Last Interglacial in the Mediterranean Sea.

A large number of vertebrate bones and lithic artifacts was recovered from the subsurface sedimentary deposits affected by trench excavation, during work to reclaim and align the course of a small stream channel in Campoverde, ~10 km northeast of the town of Anzio in the Pontina plain (Agro Pontino) (Fig. 1). The archaeological findings were the subject of preliminary publications¹⁻⁴, before being stored at the museum "Antiquarium Comunale" of Nettuno.

The area of Campoverde is a large level plateau, at elevations ranging 31-39 m a.s.l., partially dissected by fluvial incisions (Fig. 2). Recent work has evidenced the occurrence of a suite of paleosurfaces along the central coast of Latium, between Ladispoli and Anzio, identified as three coastal terraces at elevations of ca. 36 m, 26 m, and 15 m a.s.l. (Fig. 1b⁵). These terraces are interpreted as reflecting combined isostatic (e.g.⁶) and volcano-tectonic uplift since 250 ka, interpunctuated by a minor phase of collapse around 100 ka⁵, linked with the presence of the volcanic districts of the Roman Magmatic Province⁷.

Indeed, the area where these terraces are recognized corresponds to the coastal reach facing the Monti Sabatini and Colli Albani volcanic districts (Fig. 1), which were active 800 ka through 86 ka^{8,9}, and 600 ka though 36 ka¹⁰, respectively.

A 40 Ar/ 39 Ar age constraint of 129 ± 1 ka allowed correlation 11 of the 36 m terrace with the highstand of (Marine Isotopic Stage) MIS 5e (125 ka12), in good agreement with previous geochronologic constraints achieved on the sedimentary deposits forming a terrace at higher elevation, ranging 51-56 m a.s.l., providing correlation with MIS 75.13. Based on the strong age constraint for the 56 m and 36 m terraces, and lacking direct geochronologic

¹Istituto Nazionale di Geofisica e Vulcanologia, Via di Vigna Murata 605, 00143, Rome, Italy. ²Università di Roma "Sapienza", Dipartimento di Scienze della Terra, P.le Aldo Moro 5, 00185, Rome, Italy. ³Freelance, Tivoli (Rome), Italy. ⁴Università di Roma "Tor Vergata", Department of History, Humanities and Society, Via Columbia 1, 00133, Rome, Italy. 5University of York, Department of Archaeology, The King's Manor, York, UK. 6Ecomuseo dell'Agro Pontino, Via G.B. Vico 15, Latina, Italy. Correspondence and requests for materials should be addressed to F.M. (email: fabrizio. marra@ingv.it)

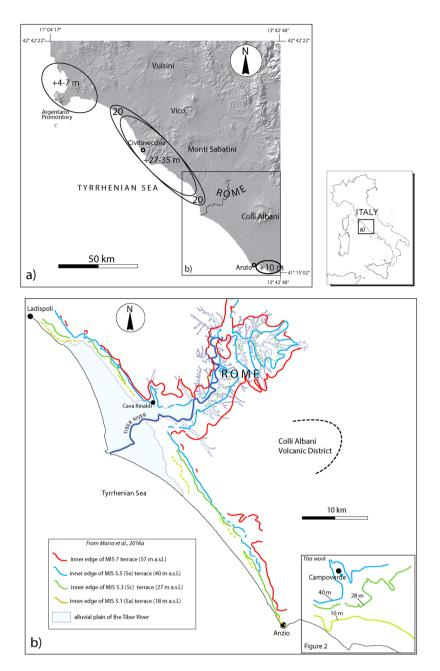


Figure 1. (a) Digital Elevation Map (TINITALY/01 square WA 6570, property of the Istituto Nazionale di Geofisica e Vulcanologia, Rome, http://tinitaly.pi.ingv.it/) of southern Tuscany and Latium regions showing the elevation (in m) of the coastal terrace of MIS 5e (also commonly reported as 5.5) in different sectors (from 15. The direct, spatial relationship between the coastal uplifted sector, comprised between the Argentario and Anzio promontories, and the location of the volcanic districts of the Roman Province⁷ (and references therein) is highlighted. (b) Inner edges of the coastal terraces of MIS 7 through MIS 5a, reconstructed in the sector between Ladispoli and Anzio 5. Inner edges and elevation (m a.s.l.) of a suite of three coastal terraces reconstructed in this work south of Anzio is also shown.

constraints for the lower terraces at $26 \,\mathrm{m}$ and at $15 \,\mathrm{m}$, they have tentatively been correlated with MIS 5c ($100 \,\mathrm{ka}$) and MIS 5a ($80 \,\mathrm{ka}$), respectively, following the principle of a staircase geometry (e.g. 14).

In contrast with the widespread morphological evidence all along the coast to the north, the terrace at 36 m was not recognized southeast of Anzio, where related literature accounts for several sea-level indicators ranging from 10 to 6 m a.s.l., which are identified as the MIS 5e sea-level¹⁵ (and references therein). In the present work, we have performed a geomorphological study of the coastal area southeast of Anzio, and we have re-analyzed the faunal remains hosted at the Nettuno museum with the aim of providing biochronological constraints to the Campoverde paleosurface, in order to check its chronological relationships with the 36 m terrace north of Anzio, and with the sea-level indicators attributed to MIS 5e in this area.

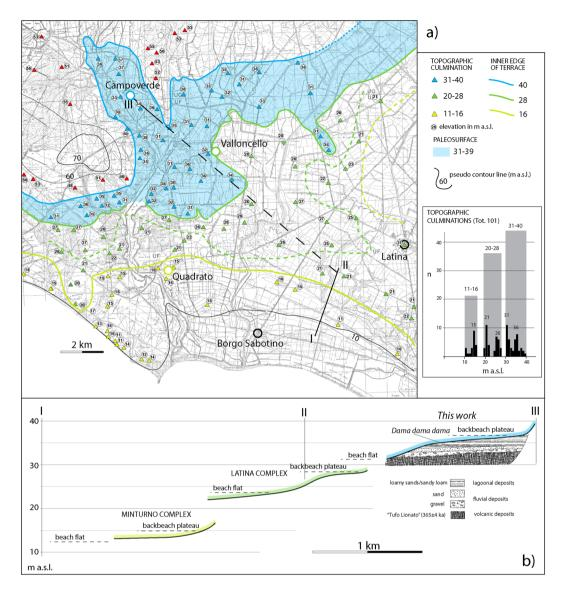


Figure 2. (a) Geomorphologic map and statistics. Three paleosurfaces ranging 11–16, 20–28, and 31–40 m a.s.l., are depicted. The topographic culminations identified in the IMG 1:25.000 maps are reported with triangles of different colors on the 1:10.000 topographic base by Regione Lazio (http://dati.lazio.it/catalog/it/dataset/carta-tecnica-regionale-1991), available under Creative Commons Attribution License (https://creativecommons.org/licens/by/4.0/). Each color is associated with an elevation range defining a paleosurface which, in turn, is established based on the statistical analysis. See text for further explanation. (b) Cross-section showing the three marine terraces recognized in this area: the lower Latina and Minturno complexes (description of the associated deposits by¹⁷ is provided in the text), and the higher Campoverde complex recognized in this study.

Moreover, we have re-analyzed the lithic artifacts recovered along with the faunal remains in Campoverde, aiming to provide techno-typological and taphonomic information to support the paleontological and paleoen-vironmental interpretations provided in this paper.

Paleontological and Palethnological Investigations

The fossil remains and lithic artifacts originally recovered at Campoverde are housed in the Paleontological and Palethnological Collection of the "Antiquarium Comunale" in Nettuno (Rome). The bone remains and the lithic artifacts were collected in two distinct areas not far from each other (CV1 and CV2) from the sediment accumulated on the ground level during excavation of the irrigation channel. For this reason, apart for a few specimens collected *in situ*, it was not possible to establish the exact stratigraphic level for most finds¹.

The mammal fossils from Campoverde have been reexamined and re-measured for the present work. Abbreviations: L.: length; B. breadth; MTD: transverse diameter of diaphysis; MAPD: antero-posterior diameter of diaphysis; DTD: distal transverse diameter; DAPD: distal antero-posterior diameter; DB/L index: distal transverse diameter/length * 100; MB/L index: transverse diameter of diaphysis/length * 100.

The lithic collection from Campoverde is composed of 562 artifacts. The first sample of 245 artifacts was techno-typologically examined in the past²⁻⁴, while the remaining lithic industries have been analysed for this paper.

Geomorphological Investigations

In the present study, paleosurfaces have been mapped following a well-established geomorphological approach 5.16, based on the identification of a set of flat surfaces characterized by topographic culminations with elevation ranging through a few meters around a mean value. Selected topographic culminations of the reconstructed paleosurfaces were detected on the 1:25.000 topographic maps of Italy edited by Istituto Geografico Militare (IGM) (sheets: 158 I SO, 158 I SE, 158 II NO, 158 II NE, 158 II SE, 158 III NO, 158 IV SE). They include all the hilltops (i.e., each elevation point within a closed, 5 m spaced contour line) and other quasi-equivalent points within almost closed contour lines bordering plateau-like sectors. Distribution of the topographic culminations has been statistically analyzed in order to verify the occurrence of discrete elevation intervals corresponding to peaks of concentration, which can be assumed as the mean value for each paleosurface. The identification of the paleosurfaces implies a combined approach that integrates statistically significant concentrations of elevations around a mean value, and the morphologic evidence for the concentration of these elevation points within a finite area, as detected in the maps.

Due to the copyright covering the topographic maps by IGM, we have used the 1:10.000 technical maps by Regione Lazio (http://dati.lazio.it/catalog/it/dataset/carta-tecnica-regionale-1991), available under Creative Commons Attribution License (https://creativecommons.org/licenses/by/4.0/), as a topographic base in Fig. 2 of this paper.

Geomorphological Reconstruction

Results of the geomorphological study are shown in Fig. 2a, where three very well-defined paleosurfaces at 11–16, 20–28, and 31–40 m a.s.l., are depicted in the coastal sector southeast of Anzio. The topographic culminations identified on the 1:25.000 maps are reported with triangles of different colors. Each color is associated with an elevation range defining a paleosurface which, in turn, is established based on the statistical analysis. Elevation ranges for the paleosurfaces are represented by grey boxes of cumulated frequency. Blue color shading is used in Fig. 2a for the 31–40 m paleosurface, while inner margins represented by solid colored lines are reported for the lower paleosurfaces, located closer to the coast.

The intermediate paleosurface is characterized by two separate peaks of concentration at 20–22 and 25–28 m a.s.l. (Fig. 2b). Similarly, the lowest paleosurface has a minor peak at 11 m and the main peak at 15 m a.s.l., and the highest one has two peaks at 31 and 36 m a.s.l. We interpret this feature as reflecting a coastal set represented by a beach flat (lowest elevation peak) and a backbeach plateau including the coastal plain (highest elevation peak), separated by the beach ridge, as illustrated in Fig. 2b.

Finally, the occurrence of a highest, less well preserved paleosurface is suggested by a series of topographic culminations ranging 51–58 m a.s.l. in the northwestern portion of this area. Given its limited extent at the margin of the investigated coastal sector, a possible inner margin for this paleosurface is not reported.

The Latina and Minturno Complexes

Remarkably, the two lowest order paleosurfaces identified by the geomorphological study, at 20–28 m and 11–16 m a.s.l., match well with two marine terraces identified by previous physiographic studies¹⁷, termed the Latina complex and the Minturno complex, respectively (Fig. 2b).

The Latina complex consists of a dissected level plateau, 20 to 25 m a.s.l., mainly composed of well-sorted fine augite-rich sands with rare intercalations of clay, representative of a brackish/marine environment¹⁷. Borehole data in¹⁷ (Fig. 2b) indicated that at a depth of 12–15 m this homogeneous sand horizon is underlain by fossiliferous calcareous muds, of lagoonal origin, with peat intercalations. On the more level and less eroded, upper part of the Latina complex, the sands are covered by a layer of greenish clay to sandy clay loam, 1.5–3.0 m in thickness.

The Minturno complex as been defined¹⁷ as consisting of an elongated ridge 8 to 15 m a.s.l., and of a posterior dissected level area, 11 to 16 m a.s.l. (Fig. 2b). Textures of the deposits range from sandy clay loam to loamy coarse sand with sparse gravel, and they are interpreted as a beachridge system, overlying greenish lagoonal clay above which the beachridge migrated. These greenish, non-stratified clays also form the top of the deposits in the level area (Fig. 2b). Outcrop data show that the clays lie conformably on loams and subsequently gravels, forming a fining upwards sequence overall¹⁷.

Based on tentative correlation with known marine terrace sequences for Latium, a correspondence with the *Tyrrhenian II* stage (approximately 127 ka, corresponding to MIS 5e) was proposed for the Minturno complex in 17, whereas only a relative, older age was assigned to the Latina complex. This correlation is derived from the elevations at which the raised beach deposits containing the warm exotic gastropod *Strombus bubonius* occur in northern Latium, namely 2–3 m (*STROMBUS III*, ~90 ka), 10–15 m (*STROMBUS II*, ~127 ka), and 18–25 m a.s.l. (*STROMBUS I*, ~200 ka) 18. Subsequently, based on the definition of characteristic aminozones (i.e., based on amino acid geochronology) previous interpretations of three distinct *Strombus* levels occurring along the Latium coast have been rejected 19, although correlation of the Minturno complex transgression with the MIS 5e interglacial of ca. 125 ka has been coinfirmed 19. The MIS 5e terrace has been successively identified at varying elevations in the area comprised between Monte Argentario and Rome, ranging over 20–36 m a.s.l. due to differential tectonic uplift, and progressively descending to ~10 m in the stable sectors to the north and to the south 15,20, see Fig. 1a). More recently 11, have provided a 40 Ar/39 Ar age of 129 \pm 1 ka on a primary volcanic layer intercalated in the deposits forming the 36 m terrace at Cava Rinaldi in the central coastal area (Fig. 1b), demonstrating its correlation with MIS 5e. Moreover, the 36 m terrace has been reconstructed 5 over a wide coastal reach, showing that it homogeneously extends between Ladispoli and Anzio (Fig. 1b), revising previous inferences of varying elevation

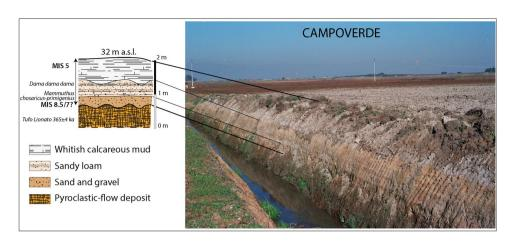


Figure 3. Outcrop of the deposits forming the Campoverde complex (photo by authors). See text for comments.

Mazza et al. 1992	this work
Elephas (Palaeoloxodon) antiquus	Palaeoloxodon antiquus
Mammuthus primigenius (archaic form)	Mammuthus ex gr. chosarichus-primigenius
Ursus sp. (cf. U. deningeri-spelaeus group)	Ursus spelaeus
Canis sp. (cf. C. mosbachensis)	Canis lupus
Equus caballus	Equus ferus
Equus hydruntinus	Equus hydruntinus
Stephanorhinus sp. (cf. S. hundsheimensis)	Stephanorhinus sp.
Stephanorhinus sp. (cf. S. hemitoechus)	Stephanorhinus cf. S. hemitoechus
Hippopotamus sp.?Megaloceros sp.	Hippopotamus cf. H. amphibius
Cervus elaphus	Megaloceros cf. M. giganteus
Cervus vel Dama	Cervus elaphus
Dama dama	Dama dama dama
Capreolus capreolus	Dama dama cf. D. d. tiberina
Bos primigenius	Capreolus capreolus
Caprini ind.	Bos primigenius

Table 1. Summary of paleontological revisions to the Campoverde mammal assemblage.

due to differential uplift rates along the coast. In contrast, it has also been shown⁵ that two lower, younger coastal terraces are present in this area, at an elevation of ca. 27 and ca. 16 m, which were previously interpreted as tectonically displaced portions of the MIS 5e terrace. No direct geochronologic constraint has been so far provided on these lower terraces, which have been tentatively correlated with MIS 5c and MIS 5a, respectively (Fig. 1b 5).

Campoverde Complex

Excavations to rectify the stream channel exposed a ca. $2.5\,\mathrm{m}$ high section at Campoverde, in the middle of the flat area at around $36\,\mathrm{m}$ a.s.l. (Figs 2 and 3). The trench cut exposed a fining-upwards sedimentary succession unconformably overlying the pyroclastic-flow deposit of Tufo Lionato (Lower Flow Unit of the Villa Senni Eruption Cycle, $365\pm4\,\mathrm{ka^{21}}$). A gravelly sand sediment of fluvial origin rich in reworked volcanics represents the basal coarse deposit of the sedimentary sequence, which grades upward into a loamy sand deposit, followed by whitish calcareous muds of a brackish/lagoonal environment. These features allow the sedimentary sequence at Campoverde to be interpreted as an aggradational succession deposited in response to sea-level rise during a glacial termination, according to the definition by 13 . It is indeed a transgressive deposit which, by analogy with the Latina and Minturno complexes defined in this area 17 , we name the Campoverde complex (Fig. 2b).

Revision of the Faunal Assemblage

The following taxa have been identified in the faunal assemblage of Campoverde (Table 1).

Elephantidae. *Palaeoloxodon antiquus.* The presence of the straight-tusked elephant is indicated by several upper and lower molars, and numerous fragments of ribs and vertebrae, and short and long limb-bones, referable to young and adult individuals.

Figure 4. (a) Upper and (b) lower molar, and (c) proximal radius of *Dama dama (ama (photos by authors).* (d) Scatter diagram of major measurements (mm) of the fallow deer subspecies proximal radius.

Mammuthus ex gr. chosaricus-primigenius. Bones and dental remains of *Mammuthus* also occur, characterized by the rather archaic structure of the molars, testified by the enamel thickness (unusual for *M. primigenius*) and by the rather broad lamellar frequency, typical of the *trogontherii-chosaricus-primigenius* transitional forms^{22–24}.

Ursidae. *Ursus spelaeus.* This species is represented by several fossil remains. The shape and size of the limb-bone fragments and especially of the upper canine are suggestive of this species rather than *U. deningeri* or *U. arctos*^{25,26}.

Canidae. Canis lupus. A mandibular fragment of modest size with a second lower molar, probably belonging to a female²⁷, testifies to the presence of this species at Campoverde.

Equidae. Equus ferus. Numerous teeth and limb-bone remains can be attributed, from morphology and large dimensions, to *E. ferus*. Upper molars and premolars display the plis caballin and symmetric and lengthened protocone; the lower cheek teeth show the lingual flexid of caballine-type and, as for the upper teeth, the plis caballin²⁸ (with references).

Equus hydruntinus. Some upper teeth and a fragmentary metacarpus belong to this small-sized equid. Upper molars display interstylar faces with a flattened trend, simple pilasters and short protocone with the typical shape of "horse hoof" 28.

Rhinoceratidae. *Stephanorhinus sp.* Many fragments of upper and lower teeth and some fragmented post-cranial bone remains of Rhinoceratidae can be referred generically to genus *Stephanorhinus*. Among these, one was probably worked to realize a bone tool.

A fragmentary upper premolar is brachydont and it shows a rather rough enamel, a marked cingulum and occlusial surface with contours similar to those of *S. hemitoechus*²⁹, and it can be prudently attributed to *Stephanorhinus* cf. *S. hemitoechus*.

Hippopotamidae. *Hippopotamus cf. H. amphibius*. A fragmented humerus can be attributed to *Hippopotamus* cf. *H. amphibius* from its small size, compatible with the dimensions of the species³⁰.

Cervidae. *Megaloceros cf. M. giganteus.* A few specimens, including two complete astragals, show the typical morphology of the Cervidae, and belong to a large cervid, probably the giant deer.

Cervus elaphus. The presence of red deer is indicated by several fragmented cranial and post-cranial bones, including some upper and lower teeth. A third lower molar belonging to an elderly individual display the very large third lobe almost completely combined with the other two. These morphological features and the dimensions (L. 28.90, B. 12.70 mm) are close to the modern forms of *C. elaphus*, which occurred in the peninsula at the onset of Late Pleistocene^{31–33}.

Dama dama ssp. Several cranial and post-cranial remains belong to the fallow deer. An upper molar shows a weak anterior and posterior cingulum, but does not display the presence of any entostyle (Fig. 4a); a rather small lower molar (L. 17.80, B. 10.0 mm) displays an imperceptible anterior cingulum and, above all, the absence of the entostyle (Fig. 4b). These morphological features permit attribution of these teeth to the recent form of modern fallow deer, D. dama dama³². A particularly thin diaphysis of metatarsus and a proximal radius (Fig. 4c,d) of reduced size can also be attributed to this subspecies.

Some post-cranial remains have the typical morphology of fallow deer³⁴, but the sizes are larger than the current *D. dama dama* and are unusual also for the Late Pleistocene fallow deer (e.g., metacarpus: MTD 21.5, MAPD 20.5 mm; tibia: DTD 36.0, DAPD 30.9 mm). Probably, these bones belong to the archaic form of modern fallow deer, *D. dama tiberina* (see³²), and can be prudently referred to *D. dama* cf. *D. d. tiberina*.

Capreolus. A couple of brachydont lower check-teeth with very small sizes can be referred to *C. capreolus*.

Bovidae. Bos primigenius. The aurochs is the most abundant taxon at Campoverde, as in the most of the Aurelian mammal assemblages³⁵. The measurements of many specimens reveal a population of large size and some skeletal elements are larger than those of *B. primigenius* from Avetrana (Taranto, Apulia), from a fossiliferous deposit referred to MIS 5³⁶. For example, a metacarpus 169 mm long and belonging to a male (DB/L and MB/L indices = 35.53 and 20.82, respectively) was estimated to have a withers height³⁷ of 170.3 cm, among the largest recorded in Italy.

The Lithic Assemblage

The lithic industries studied in the late 1990s and early 2000s belong to a technocomplex with a high percentage of corticated blanks obtained from small pebbles (<5 cm), a strong predominance of corticated and smooth striking platform, an absence of Levallois technique, and the presence of bipolar and centripetal technology of cores (Fig. 5a²⁻⁴). Unretouched blanks are rare whilst carinated blanks are abundant. Retouched blanks are extremely small and are mainly composed of denticulates, often microlithic (42,8%), side scrapers (21,1%), borers (8,8%), other tools (7,5%), end scrapers (6,8%) and choppers (6,1%) (Fig. 5a). These characteristics compare well with the lithic assemblage from Casal De' Pazzi^{3,38}, therefore suggesting an MIS 7 age³⁹.

A second collection of 317 implements from Campoverde has been recently analysed for this study. The main features are the preponderance of unretouched blanks (=179), retouched blanks (=70), cores (=26) and debris (=42). A large number of side scrapers (76%), notches and denticulates (13%) and rare borers (2%) were identified. The Levallois technique is rarely observed (3%). Cores are perfectly distributed among centripetal (23%), prepared platform (23%) and shapeless or exhausted (23%), while pseudoprismatic (11,5%), globular (8%) flaked pebbles (8%) and a single chopper core (3,5%) are identified.

The first assemblage displays diverse and interesting taphonomic evidence. A large number of artifacts exhibit a brownish polished patina (86%; Fig. 5b), a small percentage (14%) does not display no patina at all, while sharp and rounded edges are present in both categories. Moreover, ichnotraces (Fig. 5c) and encrustations (Fig. 5d) are present on a small number of implements. The ichnotraces are probably attributable to encrusting aquatic organisms, probably *vermitidae*, and suggest that the area experienced marine conditions after the lithics were discarded. The encrustations seem to support a wet habitat, since these are identified as carbonate concretions with nodules and/or crystals of manganese (or iron), and strongly suggest that these specimens come from the whitish layer of carbonate lagoon mud. Notably, the second assemblage does not show patinas or encrustation of any type.

Taphonomic analyses suggest that different depositional dynamics characterise the industries composing this collection, which certainly reached the site from diverse source areas, likely at some distance for those implements with rounded edges. Otherwise from specimens with the brownish polished patina, which point to a prolonged emplacement within a peat deposit, those without patina were most probably discarded in the area in a period of time when it was characterized by a different environmental/geological framework. Some of the brownish specimens display both ichnotraces and carbonate encrustations. Remarkably, while the first assemblage features diverse taphonomy, suggesting extremely disparate and problematic depositional dynamics, the second assemblage presents an extended homogeneity indicating an almost contemporary deposition of the artifacts.

Discussion

[1] pointed out that the exact stratigraphic position within the sedimentary succession of the majority of the finds is unknown, and that many fossil bones show evidence of transportation, suggesting that several of these may be reworked. Nevertheless, these remains were considered as a single assemblage, referred it to middle-late Middle Pleistocene¹. In fact, most of the taxa found at Campoverde (such as *Palaeoloxodon antiquus*, *Ursus spelaeus*, *Canis lupus*, *Equus ferus*, *Stephanorhinus hemitoechus*, *Hippopotamus amphibius*, *Bos primigenius*, and *Capreolus capreolus*) have their First Occurrence (FO) in Italy in the Galerian, and are well represented in the Aurelian mammal assemblages³⁵, spanning a wide temporal range (MIS 15/13 through MIS 7, i.e.: 600–200 ka, see Fig. 6).

Similarly, *Megaloceros giganteus* is reported in Italy from MIS 9, in the Torre in Pietra Faunal Unit (FU), becoming quite frequent in the Late Pleistocene and disappearing at the end of the Last Glacial^{40,41}. *Equus hydruntinus*, which was firstly recorded in the Vitinia FU, MIS 8.5–7, became more common during the Late Pleistocene, and became extinct during the middle Holocene^{35,42}. Also *Cervus elaphus*, which occurs for the first time in the Slivia FU, MIS 19, and is still living in Italy, does not offer biochronological information, because such evidence requires identification at the subspecies level only, and can be made mostly by comparison of the antlers^{31,33}, which are not reported among the fossil remains of Campoverde.

In contrast, discriminating elements are represented by *Mammuthus* and *Dama dama*. Indeed, if *M. primigenius* occurs in Italy in the Late Pleistocene, the transitional forms *M. trogontherii-chosaricus-primigenius* are recorded only from the late Galerian to middle-late Aurelian, in the Middle Pleistocene^{23,24,35,41} (Fig. 6). Among the modern forms of fallow deer, *D. dama tiberina* occurs only in the Vitinia FU, MIS 8.5–7, while *D. dama dama* occurs at the beginning of Late Pleistocene, and was particularly abundant in central-southern Italy during the last interglacial, and then progressively decreased in abundance before extinction in MIS 2^{32,41}.

The presence at Campoverde of *D. dama dama*, which occurred only in the Late Pleistocene, and of *Mammuthus* ex gr. *chosaricus-primigenius*, recorded only in the Middle Pleistocene, clearly indicates two distinct mammal assemblages. The younger one is referred to the Late Pleistocene, and should be considered to reflect the age of deposition of the aggradational succession forming the Campoverde complex. This transgressive deposit forms a marine terrace, at an elevation ranging 31–40 m, that we correlate with MIS 5e. An older faunal assemblage is referred to the late Middle Pleistocene; the occurrence of *E. hydruntinus* along with the possible occurrence of *D. dama tiberina*, constraints the time interval to the Vitinia FU, MIS 8.5–7³⁵ (Fig. 6). We interpret it as




Figure 5. (a) Lithic industry from the first technocomplex (re-drawn here from original drawings by²). (b) Artifacts displaying the brownish polished patina (authors image). (c) Ichnotraces by "vermetidae", identified on few artifacts (authors image). (d) Artifacts displaying carbonate concretions (authors image).

evidencing the occurrence of reworked material within the basal coarse deposit, incorporating misplaced fossils eroded from the older deposits forming the higher terrace of MIS 7 age, whose remnants are recognized in the northwestern sector of the investigated area, at an elevation of 51–58 m a.s.l. (Fig. 2a).

We remark that amino acid geochronology for the sand deposits at an elevation of \sim 12 m a.s.l. in the Agro Pontino (Minturno complex) provided two groups of Alle/Ile ratios (site 15 in⁴³). One considered typical of MIS 5e (0.39, within the E aminozone), and another, dominant group indicative of a later stage 5 age (0.29, within the C/D aminozone). These data suggest the occurrence of reworked, older shells from the MIS 5e terrace conglobated within the deposit of a younger transgressive cycle, according to the correlation proposed in this paper with MIS 5a for the Minturno complex.

Consistently, the techno-typological study supports interpretation of the collection recovered at Campoverde as composed of two different technocomplexes, with the first assemblage highlighting a predominance of denticulates whilst the second is mainly composed of side scrapers. Taphonomic and techno-typological characteristics suggest a different chronological attribution of the assemblages which, however, can be generally assigned to the MIS 7–5a timeframe.

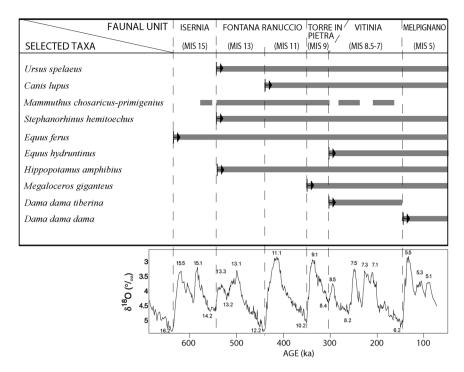


Figure 6. Biochronological scheme showing the range and the FO (black arrows) of the principal taxa constituting the faunal assemblage of Campoverde. Comparison with the Oxygen Isotope timescale¹² is also shown.

Conclusion and Final Remarks

The correlation of the 36 m terrace with MIS 5e in the investigated area south of Anzio is consistent with the wider regional geomorphological setting, where this terrace is continuously recognized in the coastal area between Civitavecchia and Anzio, and is geochronologically constrained at 129 ka (see Fig. 1b). Based on this straightforward correlation, the two lower terraces at ~26 and ~15 m in the Agro Pontino must be correlated with younger interstadials, namely MIS 5c and 5a, respectively, as already proposed for the equivalent terraces reconstructed in the central Latium coast by 5 . As a consequence, previous correlation of the lowest terrace (Minturno complex) and of the related sea-level indicators between 12 and 10 m a.s.l. with MIS 15 appears questionable, and should be revised.

Notably, this area was previously considered tectonically stable and the sea-level elevation of ca. 9 m testified by tidal notches in the Circeo promontory^{44,45} has been considered a benchmark for estimation of the maximum amplitude of the sea-level oscillation during MIS 5e in the Mediterranean Sea (e.g. ⁴⁶). We believe that the new data presented in this paper require reconsideration of the sea-level history during the Last Interglacial Stage for the central Mediterranean Sea so far conceived, as well as, provide new insights on the tectonic history of the Tyrrhenian Sea Margin of central Italy, evidencing a uniform uplift affecting the whole coastal reach of this region since 125 ka. However, no safe geochronologic constraint to this sea-level exists in the literature, and future work needs to be addressed aimed at providing direct dating of the associated deposits, as well as, of those associated with the 26 m and with the 36 m terraces in this area.

Data Availability Statement

All data generated or analysed during this study are included in this published article.

References

- 1. Mazza, P., Moggi-Cecchi, J. & Rustioni, M. Vertebrate remains from Campo Verde, Latium, central Italy. *Antropologia Contemporanea* 15, 65–83 (1992).
- 2. Vianello, F. et al. Palaeolithic from the volcanoclastic deposits of the Agro Pontino (Latium, Central Italy). Quaternaria Nova 5, 7–22 (1995).
- 3. La Rosa, M. The earliest Paleolithic industries of the Agro Pontino (Latina, Central Italy). Papers from the EAA third Annual Meeting at Ravenna 1997. Volume I: Pre- and Protohistory. BAR International Series 717, 6–10 (1998).
- 4. La Rosa, M., Mazza, P. & Rustioni, M. The elephant remains from the Agro Pontino, Latina, Central Italy. Atti del 1° Congresso Internazionale "La Terra degli Elefanti", Roma, CNR, 16-20 ottobre 2001, 205–208 (2001).
- 5. Marra, F., Florindo, F., Anzidei, M. & Sepe, V. Paleo-surfaces of glacio-eustatically forced aggradational successions in the coastal area of Rome: assessing interplay between tectonics and sea-level during the last ten interglacials. *Quaternary Science Reviews* 148, 85–100, https://doi.org/10.1016/j.quascirev.2016.07.003 (2016).
- Westaway, R., Bridgland, D. & Mishra, S. Rheological differences between Archaean and younger crust can determine rates of Quaternary vertical motions revealed by fluvial geomorphology. Terra Nova 15, 287–298 (2003).
- 7. Peccerillo, A. Plio-Quaternary volcanism in Italy. Petrology, Geochemistry, Geodynamics. Springer, Heidelberg (2005).
- 8. Sottili, G. et al. Geochronology of the most recent activity in the Sabatini Volcanic District, Roman Province, central Italy. *Journ. Volc. and Geoth. Res.* 196, 20–30, https://doi.org/10.1016/j.jvolgeores.2010.07.003 (2010).

- 9. Marra, F. et al. Major explosive activity in the Sabatini Volcanic District (central Italy) over the 800-390 ka interval: geochronological geochemical overview and tephrostratigraphic implications. Quaternary Science Reviews 94, 74–101 (2014).
- Gaeta, M. et al. Paleozoic metasomatism at the origin of Mediterranean ultrapotassic magmas: constraints from time-dependent geochemistry of Colli Albani volcanic products (Central Italy). Lithos 244, 151–164, https://doi.org/10.1016/j.lithos.2015.11.034 (2016).
- 11. Marra, F. et al. A new age within MIS 7 for the Homo neanderthalensis of Saccopastore in the glacio-eustatically forced sedimentary successions of the Aniene River Valley, Rome. Quaternary Science Reviews 129, 260–274, https://doi.org/10.1016/j.quascirev.2015.10.027 (2015).
- Lisiecki, L. E. & Raymo, M. E. A Pliocene-Pleistocene stack of 57 globally distributed benthic δ¹⁸O records. *Paleoceanography* 20(PA), 1003, https://doi.org/10.1029/2004PA001071 (2005).
- 13. Marra, F. et al. Independent ⁴⁰Ar/³⁹Ar and 14C age constraints on the last five glacial terminations from the aggradational successions of the Tiber River, Rome (Italy). Earth Planet Sci Lett. **449**, 105–117 (2016).
- 14. Bridgland, D. R. & Westaway, R. Climatically controlled river terrace staircases: a worldwide Quaternary phenomenon. *Geomorphology* 98, 285–315 (2008).
- 15. Ferranti, L. et al. Markers of the last interglacial sea-level high stand along the coast of Italy: tectonic implications. Quaternary International 145/146, 30-54 (2006).
- Marra, F., Florindo, F. & Petronio, C. Quaternary fluvial terraces of the Tiber Valley: geochronologic and geometric constraints on the back-arc magmatism-related uplift in central Italy. *Journal Scientific Reports* 7, 2517, https://doi.org/10.1038/s41598-017-02437-1 (2017)
- 17. Sevink, J. et al. A sequence of marine terraces near Latina (Agro Pontino, central Italy). Catena 9, 361-378 (1982).
- 18. Bigazzi, G., Bonadonna, F. P. & Iaccarino, S. Geochronological hypothesis on Plio-Pleistocene boundary in Latium region (Italy). Boll. Soc. Geol. It. 92, 391–422 (1973).
- 19. Hearty, P. J., Miller, G. H., Stearns, C. E. & Szabo, B. J. Aminostratigraphy of Quaternary shorelines in the Mediterranean basin. Geological Society of America Bulletin 97, 850–858 (1986).
- Nisi, M. et al. Coastal deformation between the Versilia and the Garigliano plains (Italy) since the last interglacial stage. Journal of Quaternary Science 18(8), 709–721 (2003).
- Marra, F., Karner, D. B., Freda, C., Gaeta, M. & Renne, P. R. Large mafic eruptions at the Alban Hills Volcanic District (Central Italy): chronostratigraphy, petrography and eruptive behavior. *Journ. of Volc. and Geoth. Res.* 179, 217–232, https://doi.org/10.1016/j.ivolgeores.2008.11.009 (2009).
- 22. Kotsakis, T., Palombo, M. R. & Petronio, C. *Mammuthus chosaricus* e *Cervus elaphus* del Pleistocene superiore di Via Flaminia (Roma). *Geol. Romana* 17, 411–445 (1979).
- Foronova, I. V. Mammuthus intermedius (Proboscidea, Elephantidae) from the late Middle Pleistocene of the southern Western and Central Siberia, Russia: the problem of intermediate elements in the mammoth lineage. Russian Journal of Theriology 13, 71–82 (2014)
- 24. Lister, A. M. et al. The pattern and process of mammoth evolution in Eurasia. Quaternary International 126/128, 49-64 (2005).
- 25. Capasso Barbato, L., Cerilli, E. & Petronio, C. Differenze morfologiche e morfometriche nei crani di *Ursus spelaeus e Ursus arctos. Il Ouaternario* 6(1), 67–76 (1993).
- 26. Petronio, C., Di Canzio, E. & Di Stefano, G. Morphological and biometrical differences in the limb bones of *Ursus arctos* and *Ursus spelaeus* and phylogenetical considerations on the two species. *Palaeontographica Abt. A* 269, 137–152 (2003).
- 27. Salari, L. et al. The wolf from Grotta Mora Cavorso (Simbruini mountains, Latium) within the evolution of Canis lupus L., 1758 in the Quaternary of Italy. Palaeogeography, Palaeoclimatology, Palaeoecology 476, 90–105 (2017).
- 28. Conti, N., Petronio, C. & Salari, L. The Late Pleistocene equids from "Tana delle Iene" (Ceglie Messapica, Brindisi, Southern Italy). Bollettino della Società Paleontologica Italiana 49, 227–236 (2010).
- 29. Pandolfi, L. & Marra, F. Rhinocerotidae (Mammalia, Perissodactyla) from the chrono-stratigraphically constrained Pleistocene deposits of the urban area of Rome (Central Italy). *Geobios* 48, 147–167 (2015).
- 30. Pandolfi, L. & Petronio, C. A brief review of the occurrences of Pleistocene *Hippopotamus* (Mammalia, Hippopotamidae) in Italy. *Geol. Croatica* 68, 313–319 (2015).
- 31. Di Stefano, G. & Petronio, C. A new Cervus elaphus of Middle Pleistocene age. Neues Jahrbuch für Geologie und Paläontologie abhandlungen 190, 1–18 (1993).
- 32. Di Stefano, G. & Petronio, C. Origin and evolution of the European fallow deer (*Dama*, Pleistocene). N. Jb. Geol. Paläont. Abh. 203(1), 57–75 (1997).
- 33. Di Stefano, G., Pandolfi, L., Petronio, C. & Salari, L. The morphometry and the occurrence of *Cervus elaphus* (Mammalia, Cervidae) from the Late Pleistocene of the Italian peninsula. *Rivista Italiana di Paleontologia e Stratigrafia* 121, 103–120 (2015).
- 34. Di Stefano, G. Identification of fallow deer remains on the basis of its skeletal features: taxonomical considerations. *Bollettino Società Paleontologica Italiana* 34, 323–331 (1995).
- 35. Marra, F. et al. A review of the geologic sections and the faunal assemblages of Aurelian Mammal Age of Latium (Italy) in the light of a new chronostratigraphic framework. Quaternary Science Reviews 181, 173–199 (2018).
- 36. Pandolfi, L., Petronio, C. & Salari, L. Catastrophic death assemblages from the Late Pleistocene of Italy: The case of Avetrana karst filling (Taranto, southern Italy). Riv. It. Paleont. Strat. 119, 109–124 (2013).
- 37. Matolcsi, J. Historesche Erforschung der Köpergrösse des Rindes auf Grund von ungarischen Knochen material. Zeitschrift für Tierzüchtung und Züchtungsbiologie 87, 89–137 (1969).
- 38. Anzidei, A. P. & Gioia, P. The lithic industry at Rebibbia-Casal de Pazzi. Papers of the forth Conference of Italian Archaeology, New Developments in Italian Archaeology, Part one. *Accordia Research Institute* **156** (1990).
- 39. Marra, F. et al. The Aggradational Successions of the Aniene River Valley in Rome: Age Constraints to Early Neanderthal Presence in Europe. PLoS ONE 12(1), e0170434, https://doi.org/10.1371/journal.pone.0170434 (2017).
- 40. Gliozzi, E. et al. Biochronology of selected Mammals Molluscs and Ostracods from the Middle Pliocene to the Late Pleistocene in Italy The state of the art. Rivista Italiana di Paleontologia e Stratigrafia 103, 369–388 (1997).
- 41. Petronio, C., Bellucci, L., Martinetto, E., Pandolfi, L. & Salari, L. Biochronology and Palaeoenvironmental changes from the Middle Pliocene to the Late Pleistocene in Central Italy. *Geodiversitas* 33, 485–517 (2011).
- 42. Salari, L. & Masseti, M. Attardamenti olocenici di *Equus hydruntinus* Regalia, 1907 in Italia. In: Thun Hohenstein, U., Cangemi, M., Fiore, I. & De GrossiMazzorin, J. (Eds), Atti del 7° Convegno Nazionale di Archeozoologia, Annali dell'Università degli Studi di Ferrara. Museologia Scientifica e Naturalistica 12, 313–320 (2016).
- 43. Hearty, P. J. & Dai Pra, G. Aminostratigraphy of quaternary marine deposits in thew Lazio region of central Italy. Zeitschrift fur Geomoprph., Suppl. Bd. 62, 131–140 (1986).
- 44. Antonioli, F, Silenzi, S., Vittori, E. & Villani, C. Sea level changes and tectonic stability: precise measurements in 3 coastlines of Italy considered stable during the last 125 ky. *Physics and Chemistry of the Earth* 24 (A), 337–342 (1999).
- 45. Antonioli, F., Ferranti, L. & Kershaw, S. A glacial isostatic adjustment origin for double MIS 5.5 and Holocene marine notches in the coastline of Italy. *Quaternary International* 145, 19–29 (2006).
- 46. Antonioli, F. et al. Tidal notches in Mediterranean Sea: a comprehensive analysis. Quaternary Science Reviews 119, 66-84 (2015).

Acknowledgements

We are grateful to Serena De Francesco, Director at museum "Antiquarium Comunale" in Nettuno, to Annalisa Zarattini and Micaela Angle of Soprintendenza Archeologia del Lazio e dell'Etruria meridionale, for authorizing the study of the fossil remains and of the lithic industries, and the reproduction of photographs of the materials from Campoverde. We also thank Enrico Latini, discoverer of the Campoverde site, for precious information and field support. This research has been financially supported by the DTS-MIUR NextData project.

Author Contributions

F.M. designed the geologic study, performed the geomorphological study, and wrote the paper. C.P. performed the paleontological analyses and wrote the paleontological section. G.D.S. and L.S. performed the paleontological analyses and contributed to write the paleontological section. P.C., M.G., M.L.R. and M.F.R. performed the palethnological analyses and wrote the palethnological section. F.F. contributed to the writing of the text, discussed the results of the study and commented on the manuscript.

Additional Information

Competing Interests: The authors declare no competing interests.

Publisher's note: Springer Nature remains neutral with regard to jurisdictional claims in published maps and institutional affiliations.

Open Access This article is licensed under a Creative Commons Attribution 4.0 International License, which permits use, sharing, adaptation, distribution and reproduction in any medium or format, as long as you give appropriate credit to the original author(s) and the source, provide a link to the Creative Commons license, and indicate if changes were made. The images or other third party material in this article are included in the article's Creative Commons license, unless indicated otherwise in a credit line to the material. If material is not included in the article's Creative Commons license and your intended use is not permitted by statutory regulation or exceeds the permitted use, you will need to obtain permission directly from the copyright holder. To view a copy of this license, visit https://creativecommons.org/licenses/by/4.0/.

© The Author(s) 2018